
LAKEWOOD WEST COLFAX SAFETY PROJECT

WCCA February 21, 2024



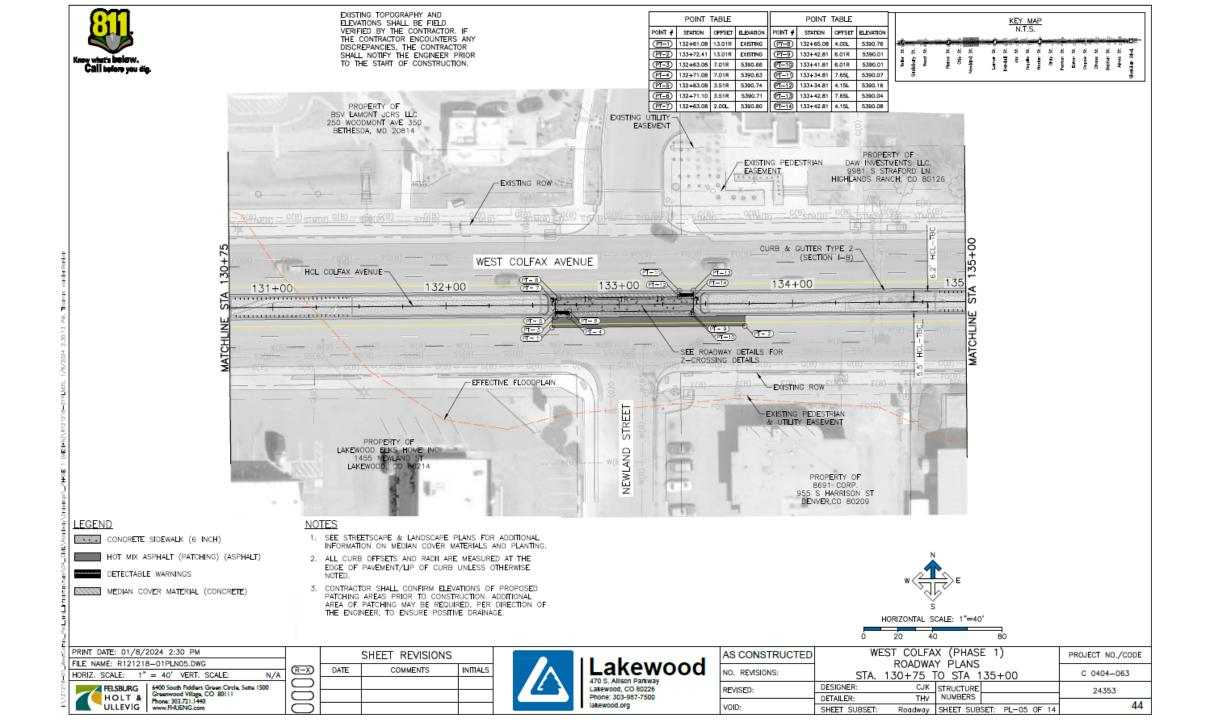
PROJECT PROGRESS:

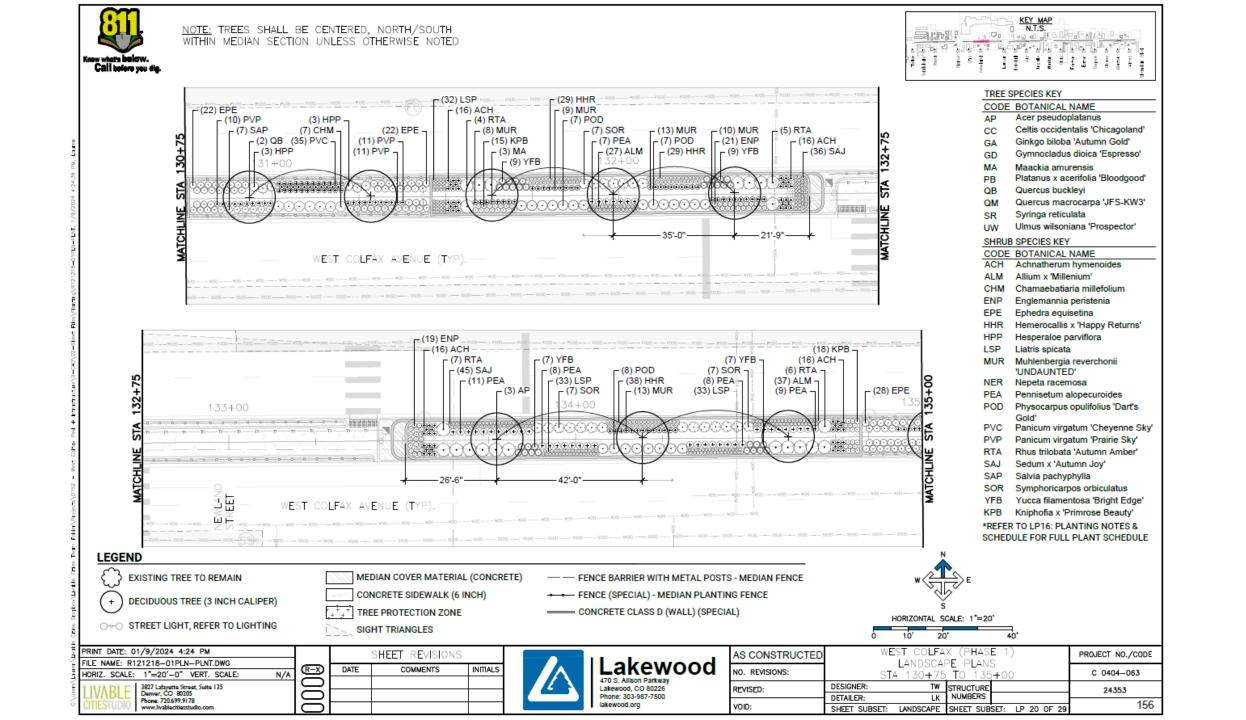
- Phase 1
 - Final Plans, Specifications and Clearances have been submitted
 - Construction coordination

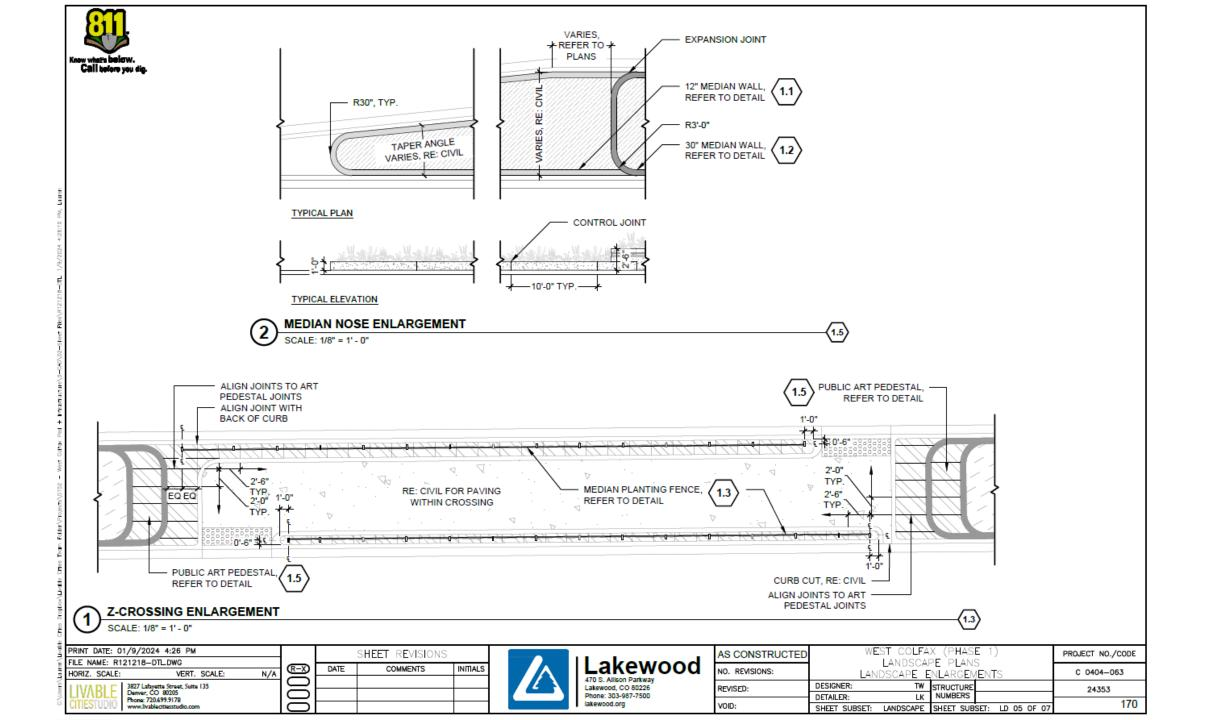


	PoDI / NHS							Rel	oted Projects:	
	,							F	Project Number 0	
<section-header><section-header></section-header></section-header>	NATIONAL HIGHWAY SYSTEM				od			Project Code 2	5758	
<section-header><section-header></section-header></section-header>										
Minimum SLSJ, verteilig (Vert) 2045 Design Speed (WPH) 35 H042/35 VERT 26,000 4/6 35 H042/35 VERT 26,000 106 CT-1 UNDSCAPE TABLITONIS UNDSCAPE TABLITONIS UNDSCA	STATION WEST COLFAX AVENUE 113+61.52 BEGIN ROADWAY 177+39.82 END ROADWAY TOTALS SUMMARY Roadway GROSS AND NET LENGTH CDOT/CITY OF LAKE Minimum Curve Radius (Feet) Maximum Grade	UNEAR ROADWAY 6,378.30 6,378.30 UN. FT. 6,378.30 6,378.30 6,378.30 CWOOD DESIGN	MAJOR STRUCTURE 0.00 MILES 1.21 1.21 DATA	GOLDEN BEGIN PROJECT STA. 113+61.52	MPROVEMENTS (PHASE I PROJECT NUMBER: C 04 CDOT CODE: 24353 LAKEWOOD, CO) HO4-O63 DENVER END PROJECT ISA 177+39.82	SHEET NO. 1 2 3 - 5 6 - 9 10 - 11 12 13 14 15 - 19 20 - 24 26 - 39 40 - 53 54 - 55 57 - 61 62 - 64 62 - 64 62 - 61 62 - 61 62 - 71 73 - 86 87 - 100 101 - 114 115 - 116 117 - 130 131 - 134	DWG. NO. T-1 SP-1 GN-1 TO GN-3 TY-1 TO TY-4 SAQ-1 TO SAQ-2 TB-1 TB-1 SC-1 TO SAQ-2 ST-1 SC-1 TO SC-5 GM-1 TO GM-5 KM-1 RM-1 TO RD-2 DT-1 DR-1 TO PC-3 SW-1 TO SW-7 ET-1 EI-1 TO EI-14 EN-1 TO EN-14 EF-1 TO EN-14 EF-1 TO EF-14 IR-3 TO IR-20 IR-3 TO IR-20	DESCRIPTION TITLE SHEET STANDARD PLANS LIST GENERAL NOTES SUMMARY OF APPROXIL TABULATION OF CADW TABULATION OF CADW TABULATION OF CARTHI SURVEY CONTROL DIAG GEOMETRIC LAYOUT PROJECT KEY MAP REMOVAL AND RESET F ROADWAY DETAILS DRAINAGE TABULATIONS DRAINAGE PLANS DRAINAGE PLANS DRAINAGE PLANS DRAINAGE PROFILES SWMP TEMPLATE TABULATION OF EROSK INTERIM GRADING & ERO IRRIGATION NETAILS	Y QUANTITIES WORK QUANTITIES HEET RAM PLANS DN CONTROL QUANTITIES DSION CONTROL PLANS SION CONTROL PLANS
VICINITY MAP 173 LBP-1 Udentike & Electrical, Electr	Maximum Design Speed (MPH) 35 HORIZ/35 VERT 2045 Design Traffic 26,000							LT-1 LANDSCAPE TABULATIONS LP-1 TO LP-29 LANDSCAPE PLANS LD-1 TO LD-7 LANDSCAPE DETAILS		
PRINT DATE: 01/10/2024 10:44 AM SHEET REVISIONS PRINT DATE: 01/10/2024 10:44 AM SHEET REVISIONS <td colspan="7"></td> <td colspan="2">LEP-2 LIGHTING & ELECTRICAL TABULATIONS LEP-3 TO LEP-16 LIGHTING & ELECTRICAL PLANS LEP-17 TO LEP-23 LIGHTING & ELECTRICAL DETAILS & SCHEDULE LEP-24 TO LEP-37 PHOTOMETRIC PLANS</td>								LEP-2 LIGHTING & ELECTRICAL TABULATIONS LEP-3 TO LEP-16 LIGHTING & ELECTRICAL PLANS LEP-17 TO LEP-23 LIGHTING & ELECTRICAL DETAILS & SCHEDULE LEP-24 TO LEP-37 PHOTOMETRIC PLANS		
FILE NAME: A121218-01TIL01.DWG HORIZ. SCALE: N/A VERT. SCALE: N/A FELSBURG HOLT & COMMENTS INITIALS HORIZ. SCALE: N/A VERT. SCALE: N/A HOLT & COMMENTS INITIALS HOLT & COMM	229 - 232 233 - 234EG-1 TO EG-4 PH-1 TO PH-2 235ENGINEERING GEOLOGY CONSTRUCTION PHASING PLAN CONSTRUCTION TRAFFIC CONTROL TABULATI CONSTRUCTION TRAFFIC CONTROL TABULATI CONSTRUCTION TRAFFIC CONTROL TABULATI CONSTRUCTION TRAFFIC CONTROL TABULATI 235ADVERTISEMENT PLAN SET 260 JANUARY 2024261 - 263 264UTH-1 TO UTH-3 UTH-1 TO UTH-3 265 - 278 279 - 300UTH-1 TO UTH-4 VITLITY TRAFFIC CONTROL TABULATI UTILITY TRAFFIC CONTR									
FELSBURG H O LT & 6400 South Fiddlers Green Circle, Suite 1500 Greenwood Villags, CO 80111 Phone: 303-987-7500 AV 0 S. Allow Control Parkway Descent South Fiddlers Green Circle, Suite 1500 Phone: 303-987-7500 REVISED: DESIGNER: CJK STRUCTURE STRUCTURE 24353	FILE NAME: A121218-01TTL01.DWG	;					WES			
	FELSBURG 6400 South Fiddler Greenwood Village HOLT & Phone 303 771 144	s Green Circle, Suite 1500 , CO 80111 40			Lakewood, CO 80226 Phone: 303-987-7500	REVISED:	DETAILER:	THV NUMBE	RS	24353

4









PROJECT PROGRESS:

- Phase 2
 - Design progressing
 - Lamar Pond being retrofitted for water quality
 - Final ROW plans submitted to CDOT for final review
 - Environmental clearances underway
 - Ongoing Coordination

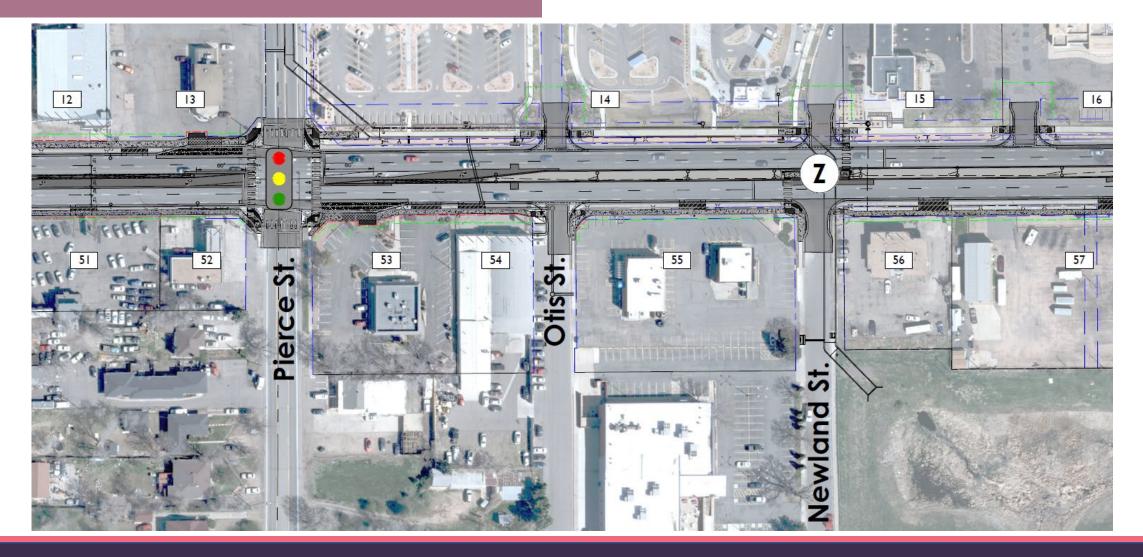


PROJECT PROGRESS:

- Project coordination Major ongoing effort
 - Access modification coordination to begin soon
 - North Dry Gulch
 - W. Colfax Waterline
 - Utility Coordination Ongoing



Phase 1+2 Design



Phase 1+2 Design



30-DAY COMMUNITY ENGAGEMENT LOOKAHEAD



- Continue to meet with individual business owners as needed
- Community and Stakeholder Engagement Summary Report (posted on website)

Project Website



https://www.LakewoodTogether.org/WestColfax



WEST COLFAX SAFETY PROJECT

